2021 QAP - Location Efficiency Methodology

Location efficiency is defined by Minnesota Housing through a combination of access to transit and walkability criteria in the Twin Cities 7-County Metropolitan Area and Greater Minnesota.

Twin Cities Metropolitan Area

In the Twin Cities 7-County Metropolitan Area, applicants can receive up to 9 points for location efficiency. First, applicants can select one of three levels of access to transit. Second, applicants can select one of two levels for walkability as measured by Walk Score (<u>www.walkscore.com</u>). Points can be claimed for both categories together, or for one category separately.

• Access to Transit (one of the following): Applicants can map project locations and determine access to transit points at the Minnesota Housing Community Profiles tool: www.mnhousing.gov > Research & Publications > Community Profiles				
Proximity to	Locations within ½ mile of a planned ¹ or existing LRT, BRT, or Commuter Rail Station. As of publication, lines include: Hiawatha, Central Corridor, Bottineau,	Points		
LRT/BRT/Commuter Rail Station	and Southwest LRT, Northstar Commuter Rail, and stations of the Cedar Ave, Snelling, Penn, D Line, and I-35W rapid bus lines.	7		
Proximity to Hi-Frequency Transit Network	Locations located within ¼ mile of a fixed route stop on Metro Transit's Hi- Frequency Network.	4		
Access to Public Transportation	Locations within one quarter mile of a high service ² public transportation fixed route stop or within one half mile of an express route bus stop or park and ride lot.	2		
Walkability (one of the following):				
Walk Score of 70+	Walk Score is based on results from the following tool: <u>www.walkscore.com</u> . Applicant must submit a dated print out of locations' Walk Score from the Walk	2		
Walk Score of 50-69	Score tool. ³	1		

The following map shows areas with access to transit. An interactive version of this map is accessible at: www.mnhousing.gov Policy & Research > Community Profiles.

¹ Includes planned stations on future transitways that are in advanced design or under construction. To be considered in advanced design, transitways need to meet the following criteria: completion of an Environmental Impact Statement, station area planning underway, and adoption by the Metropolitan Council Transportation Policy Plan. Transitways entering into advanced design after publication will be eligible, but data may not be available using Minnesota Housing scoring tools.

² High service fixed route stop defined as those serviced during the time period 6 AM through 7 PM and with service approximately every half hour during that time.

³ If applicants would like to request revisions of a location's Walk Score, they may contact Walk Score directly with details of the request to <u>mhfa-request@walkscore.com</u>. Walk Score staff will review the request and make necessary adjustments to scoring within 45 business days. If an address cannot be found in the Walk Score tool, use closest intersection within ¼ mile of the proposed location.

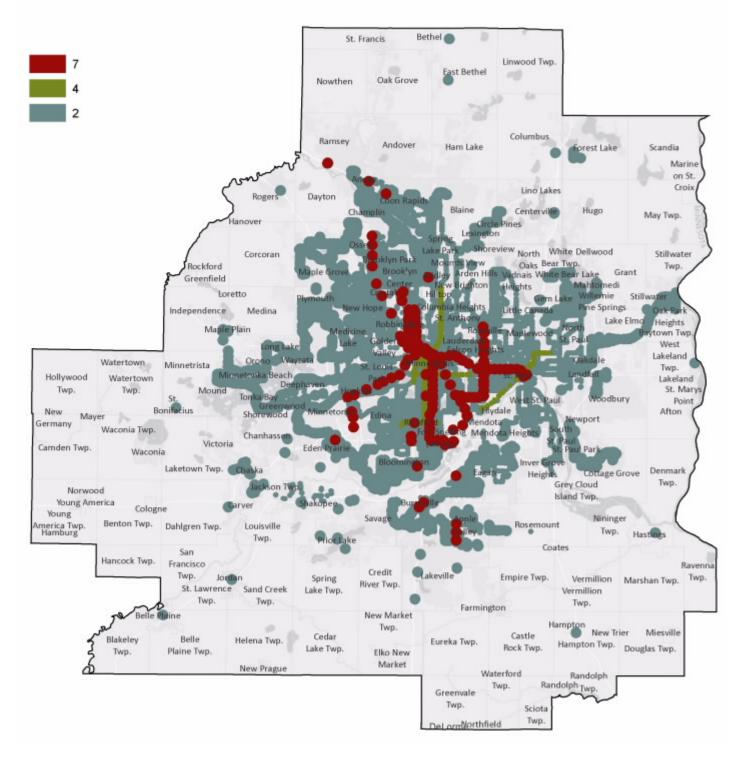


Figure 1: Transit Access Point Levels in the Twin Cities Metro

Map Source: Minnesota Housing analysis of Metro Transit data on Hi-Frequency Network, Planned and Existing Transit Lines, bus service, and park and rides (obtained May 2019)

Greater Minnesota – Urbanized Areas

For urbanized areas, defined by the U.S. Census as places with populations greater than 50,000, applicants can receive up to 9 points total. Applicants can claim points for access to fixed route transit and walkability together, or for either category separately. These areas, identified by the Minnesota Department of Transportation (MnDOT)⁴, are in and around Duluth, East Grand Forks, La Crescent, Rochester, Moorhead, Mankato, and St. Cloud.

For urbanized areas:

Access to Transit (one of the following):		
Within ¼ mile of existing or planned ⁵ fixed route transit stop		7
Between ¼ mile and ½ mile of existing or planned fixed route transit stop		4
Within 1/2 mile of an express bus route stop or park and ride lot		4
Walkability (one o	f the following):	
Walk Score of 70+	Walk Score is based on results from the following tool:	2
Walk Score of 50-69	www.walkscore.com. Applicant must submit a dated print out of locations' Walk Score from the Walk Score tool. ⁶	1
• The proposed housing must h	ave access to transit service Monday through Friday for a minimum of 10 hours	per day.
• The maps in Figure 2 displa Rochester, Moorhead, Manka	y fixed route stops and $\frac{1}{4}$ and $\frac{1}{2}$ mile buffers in Duluth, East Grand Forks, ato, and St. Cloud.	La Crescent,

⁴ Greater Minnesota Transit Investment Plan: <u>http://www.dot.state.mn.us/transitinvestment/</u>

⁵ For a Greater Minnesota planned stop to be eligible for points under the QAP, applicants must provide detailed location and service information including time and frequency of service, along with evidence of service availability from the transit authority providing service. The planned stop or route must be available Monday through Friday and provide service every 60 minutes for a minimum of 10 hours per day.

⁶ If applicants would like to request revisions of a location's Walk Score, they may contact Walk Score directly with details of the request to <u>mhfa-request@walkscore.com</u>. Walk Score staff will review the request and make necessary adjustments to scoring within 45 business days. If address cannot be found in the Walk Score tool, use the closest intersection within ¼ mile of the proposed location.

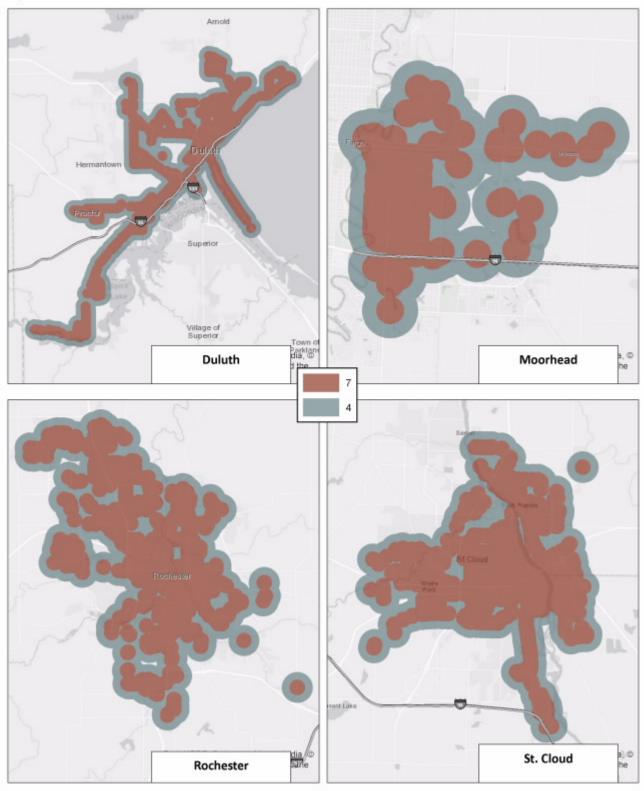


Figure 2: Transit Access Point Levels in Greater Minnesota

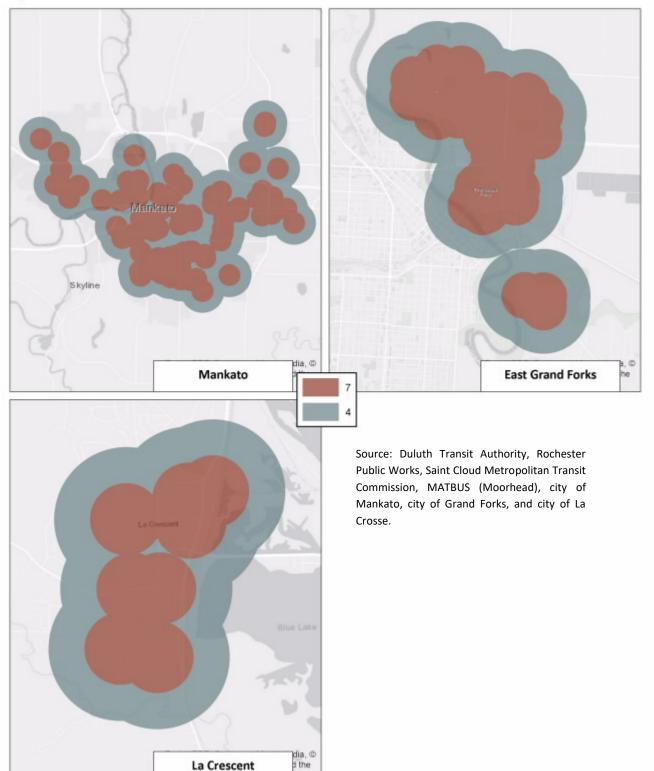


Figure 2: Transit Access Point Levels in Greater Minnesota

Greater Minnesota – Rural and Small Urban Areas

For rural and small urban areas, places with populations less than 50,000, applicants can receive up to 9 points total. Applicants can claim points for access to route deviation service or demand response/dial-a-ride and walkability together, or for either category separately. Route deviation service is different from fixed route transit in that the vehicle may leave its predetermined route upon request by passengers to be picked up or returned to destinations near the route, after which the vehicle returns to the predetermined route. Passengers may call in advance for route deviations similar to that of demand response/ dial-a-ride or access the service at designated route stops without advanced notice. Demand response usually involves curb-to-curb or door-to-door service with trips scheduled in advance (also known as "Dial-A-Ride").

Go to MnDOT's website (<u>http://www.dot.state.mn.us/transit/riders/index.html</u>) to locate a projects transit service provider.

For rural and small urban areas:

Access to Transit (one of the following):		<u>Points</u>	
Within ½ mile of an existing or planned designated stop that has service every 60 minutes ⁷ <u>OR</u> within ½ mile of a commuter rail station <u>OR</u> served by demand response/dial-a-ride with same day service available			
Served by demand response/dial-a-ride with prior day notice		4	
Demand response/dial-a-ride service not meeting the scheduling terms above		2	
Walkability (one of the formation o	ollowing):		
Walk Score of 50+	Walk Score is based on results from the following tool:	2	
Walk Score of 35-49	www.walkscore.com. Applicant must submit a dated print out of locations' Walk Score from the Walk Score tool. ⁸	1	
 The proposed housing must have access to transit service Monday through Friday for a minimum of 10 hours per day. For proposed housing in communities with deviated route service but beyond the ½ mile requirement, requests for route 			

 For proposed housing in communities with deviated route service but beyond the ½ mile requirement, requests for route deviations must meet the advanced notice requirements for demand response in that pointing category to receive the points.

⁷ For a Greater Minnesota existing or planned stop to be eligible for points under the QAP, applicants must provide detailed location and service information including time and frequency of service, along with evidence of service availability from the transit authority providing service. The existing or planned stop must be available Monday through Friday and provide service every 60 minutes for a minimum of 10 hours per day, with the exception of the commuter rail transit stations serviced by Metro Transit.

⁸ If applicants would like to request revisions of a location's Walk Score, they may contact Walk Score directly with details of the request to <u>mhfa-request@walkscore.com</u>. Walk Score staff will review the request and make necessary adjustments to scoring within 45 business days. If address cannot be found in the Walk Score tool, use the closest intersection within ¼ mile of the proposed location.